The Future of **U.S.** Critical **Minerals Supply**





















Forward-looking statements

TSX-V: PGE OTCQB: PGEZF FSE: JOG

FORWARD-LOOKING INFORMATION

This presentation contains certain forward-looking statements that reflect the current views and/or expectations of Stillwater Critical Minerals Corp. (the "Company", "Stillwater Critical Minerals", or "SWCM") with respect to its business and future events including statements regarding its exploration plans and the Company's expectations respecting future exploration results, the markets for the minerals underlying the Company' projects, and growth strategies. Forward-looking statements are based on the then-current expectations, beliefs, assumptions, estimates and forecasts about the business and the markets in which the Company operates. Investors are cautioned that all forward-looking statements involve risks and uncertainties, including: the inherent risks involved in the exploration and development of mineral properties, the uncertainties involved in interpreting drill results and other exploration data, the uncertainties respecting historical resource estimates, the potential for delays in exploration or development activities, the geology, grade and continuity of mineral deposits, the possibility that future exploration, development or mining results will not be consistent with the Company's expectations, accidents, equipment breakdowns, title and permitting matters, labour disputes or other unanticipated difficulties with or interruptions in operations, fluctuating metal prices, unanticipated costs and expenses, uncertainties relating to the availability and costs of financing needed in the future and regulatory restrictions, including environmental regulatory restrictions. These risks, as well as others, including those set forth in the Company's filings with Canadian securities regulators, could cause actual results and events to vary significantly. Accordingly, readers should not place undue reliance on forward-looking statements and information. There can be no assurance that forward-looking information, or the material factors or assumptions used to develop such forward looking information, will prove to be accurate. The Company does not undertake any obligations to release publicly any revisions for updating any voluntary forwardlooking statements, except as required by applicable securities law.

TECHNICAL INFORMATION

The scientific and technical information in this presentation has been reviewed by the following non-independent qualified persons (as defined in NI 43-101): (a) in respect of the Stillwater West Project, Mike Ostenson, P. Geo., who is a Project Geologist of the Company; and (b) all other projects of Stillwater Critical Minerals, Debbie James, P. Geo, who is an independent consultant to the Company.

Mineral resources which are not mineral reserves do not have demonstrated economic viability. With respect to "indicated mineral resource" and "inferred mineral resource", there is a great amount of uncertainty as to their existence and a great uncertainty as to their economic and legal feasibility. It cannot be assumed that all or any part of a "measured mineral resource", "indicated mineral resource" or "inferred mineral resource" will ever be upgraded to a higher category.

CAUTIONARY NOTE TO U.S. INVESTORS REGARDING RESOURCE ESTIMATES

The terms "mineral resource", "measured mineral resource", "indicated mineral resource", "inferred mineral resource" used herein are Canadian mining terms used in accordance with NI 43-101 under the guidelines set out in the Canadian Institute of Mining and Metallurgy and Petroleum (the "CIM") Standards on Mineral Resources and Mineral Reserves, adopted by the CIM Council, as may be amended from time to time. These definitions differ from the definitions in the United States Securities & Exchange Commission ("SEC") Industry Guide 7. In the United States, a mineral reserve is defined as a part of a mineral deposit which could be economically and legally extracted or produced at the time the mineral reserve determination is made. While the terms "mineral resource", "measured mineral resource," "indicated mineral resource", and "inferred mineral resource" are recognized and required by Canadian regulations, they are not defined terms under standards in the United States and normally are not permitted to be used in reports and registration statements filed with the SEC. As such, information contained herein concerning descriptions of mineralization and resources under Canadian standards may not be comparable to similar information made public by U.S. companies in SEC filings. Accordingly, information herein containing descriptions of our mineral deposits may not be comparable to similar information made public by US companies subject to the reporting and disclosure requirements under US federal securities laws and the rules and regulations thereunder.

THIRD-PARTY INFORMATION

Where this presentation quotes any information or statistics from any external source, it should not be interpreted that the Company has adopted or endorsed such information or statistics as being accurate. Some of the information presented herein, including scientific and technical information on third-party projects, is based on or derived from statements by third parties, has not been independently verified by or on behalf of the Company and the Company makes no representation or warranty, express or implied, respecting the accuracy or completeness of such information or any other information or opinions contained herein, for any purpose whatsoever. References to third-party projects herein are for illustrative purposes only and are not necessarily indicative of the exploration potential, extent or nature of mineralization, or potential future results of the Company's projects.





The Need For Domestic Supply of

Critical Minerals



Reliance on imported critical minerals poses a threat to the **national** and economic security of the United States



Most of the world's nickel comes from Indonesia and carries much higher environmental and humanitarian costs than nickel sulphide sourced in the first world

The US government is actively funding domestic supply chains for critical minerals to address identified geopolitical risks in supply





TSX-V: PGE

China controls 80% of global critical mineral supply (nickel 68%, cobalt 73%, graphite 100%)



OTCQB: PGEZF

The US government set a goal to cut greenhouse gas emissions in half by 2030 and reach net zero by 2050

FSE: JOG



Electrification
is driving demand
for a variety of
metals



Deglobalization and increased domestic manufacturing are also driving commodity demand



The shift to green energy sources is increasing the demand for critical minerals



Critical Mineral Supply in the USA

The Largest Nickel Project In An Active U.S. Mining District

Stillwater Critical Minerals is focused on advancing world-class resources of **critical minerals** at our flagship Stillwater West Ni-Cu-Co-PGE + Au project in the iconic Stillwater mining district in Montana, USA.



Vision: Become a primary U.S. source of lowcarbon critical minerals



Well positioned with world-class geology in an expanding and famously metal-rich US mining district



Nine minerals that have been identified as critical to domestic security and electrification





Success in Advancing Major Mining Projects

Michael Rowley

President & CEO, Director

Co-founder of Stillwater Critical Minerals with over 30 years of executive experience in the exploration, mineral processing, and mine environmental industries.

Danie Grobler, Ph.D.

Vice-President, Exploration

World-recognized expert in battery and platinum group metals. 25+ years experience in global exploration, including Head of Geology and Exploration for Ivanhoe Mines.

Albie Brits, P.Geo.

Senior Geologist

28+ years focused on the advancement of projects from grassroots to production. Former Senior Geologist and Manager Project Geology for Ivanhoe Mines.

Greg Johnson

Executive Chairman

More than 30 years in exploration, development of large-scale mining projects raising over \$650 million in project financing. Co-founder of NovaGold Resources.

Gregor Hamilton

Independent Director

Over 25 years experience in mining sector as a geologist, investment banker and entrepreneur. Global experience in capital markets, M&A and structured finance.

Nora Pincus

Independent Director

15+ years senior experience in mine law and finance focused on global capital markets and M&A. Currently V-P Corp Dev at Empress Royalty and past Managing Dir. at Nebari Partners.

Gordon Toll

Independent Director

Over \$5B raised in the resource industry with 50+ years experience. Past senior roles with Ivanhoe Mines and Fortescue Minerals, BHP Billiton, and Rio Tinto.

Prof. Wolfgang Maier, Ph.D.

Senior Geologic Advisor

25+ years global experience in mafic-ultramafic igneous systems and formation of magmatic ore deposits. 144 publications receiving 5,175 citations to date.

Mike Ostenson, P.Geo.

Managing Geologist, Qualified Person

24+ years experience in the Stillwater district. Senior technical roles for Beartooth Platinum, Stillwater Mining Co. and AngloGold.

- Experience -











Advisory & Corporate Team

Justin Modroo, P.Geo. Project Geophysicist	24+ years industry experience, including Stillwater Complex work with Premium Exploration and Beartooth Platinum
Harry Burgess, P.Eng. Advisor, Mining & Mine Engineering	40+ years of mine engineering and management experience including senior positions with Anglo-American and others in Zambia and South Africa. Co-founder of Micon International
Garth Kirkham, P.Geo. P.Geoph. Advisor, Geology & Mining	34+ years experience in the mineral exploration industry. Founder of Kirkham Geosystems Ltd and was a founding director of Stillwater Critical Minerals
Doug Warkentin, P.Eng. Advisor, Processing & Metallurgy	30+ years of experience in the mining and mineral processing industries. Currently Senior Metallurgist at Kemetco Research Inc. Co-founder of Stillwater Critical Minerals
Rebecca Moriarty Chief Financial Officer	Chartered Professional Account with over 20 years experience in mining industry. Formerly Manager with Pricewaterhouse Coopers, focused on mineral resource sector
Susan Henderson Corporate Secretary	20+ years of experience in the mineral resource sector providing financial analysis, reporting and management support for companies from exploration to development
Chris Ackerman Communications	10+ years Corporate Development and IR experience, with extensive background in private industry and government. Currently Senior Management with Metallic Group peers, Metallic Minerals Corp. and Granite Creek Copper



Stillwater Team / Montana Core shack



Strategic Investment

9.99% Position June 2023

GLENCORE

Key terms

\$4.94 million initial investment by Glencore with an option to increase their ownership to 15.87% for an additional **\$5.19 million**.

This strategic investment will support continued expansion at the Stillwater West project.

Technical committee provides access to Glencore's substantial technical expertise in global magmatic systems.

Glencore's Nickel Operations

Glencore is a global expert in nickel and one of the world's largest natural resource companies

OTCQB: PGEZF

FSE: JOG



TSX-V: PGE



Our Partners

Top Industry Expertise



TSX-V: PGE

OTCQB: PGEZF

FSE: 5D32



Our Projects

Portfolio & Strategy

- Focus on flagship Stillwater West project
- 100% ownership on three district-scale assets that are adjacent to world-class mines/deposits
- 100% ownership on Duke Island Ni-Cu-PGE project (AK), and back-in right on Yankee-Dundee Mine (BC)

STILLWATER WEST PROJECT

















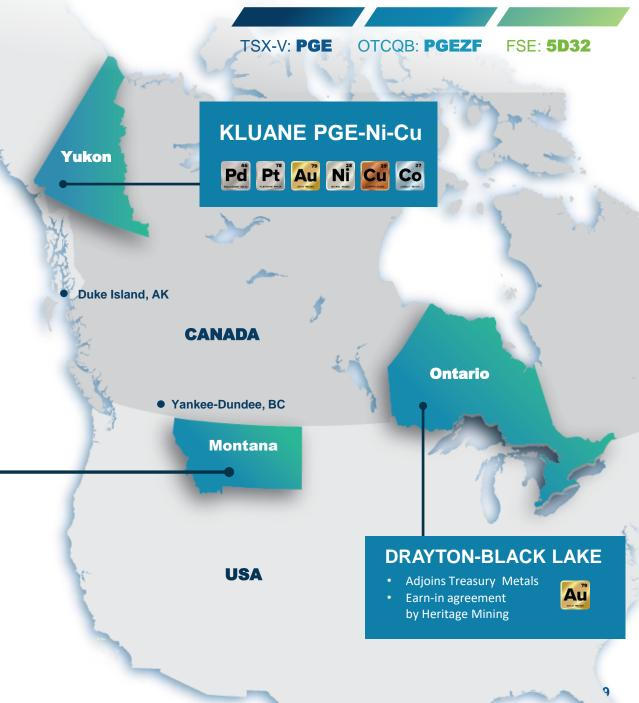


2023 NI43-101 expanded mineral resource estimate:

1.6Blbs Ni-Cu-Co

3.8Moz Pd-Pt-Rh-Au

- World-class geology shared with major producer Sibanye-Stillwater
- Active and expanding mine district
- Exceptional expansion potential





TSX-V: **PGE** OTCQB: **PGEZF** FSE: **J0G**

Expansion Announced January 2023

- 62% increase driven by a modest drill program
- Low discovery cost
- Significant expansion potential
- Results pending from 2023 expansion drill campaign
- Planned resource expansion

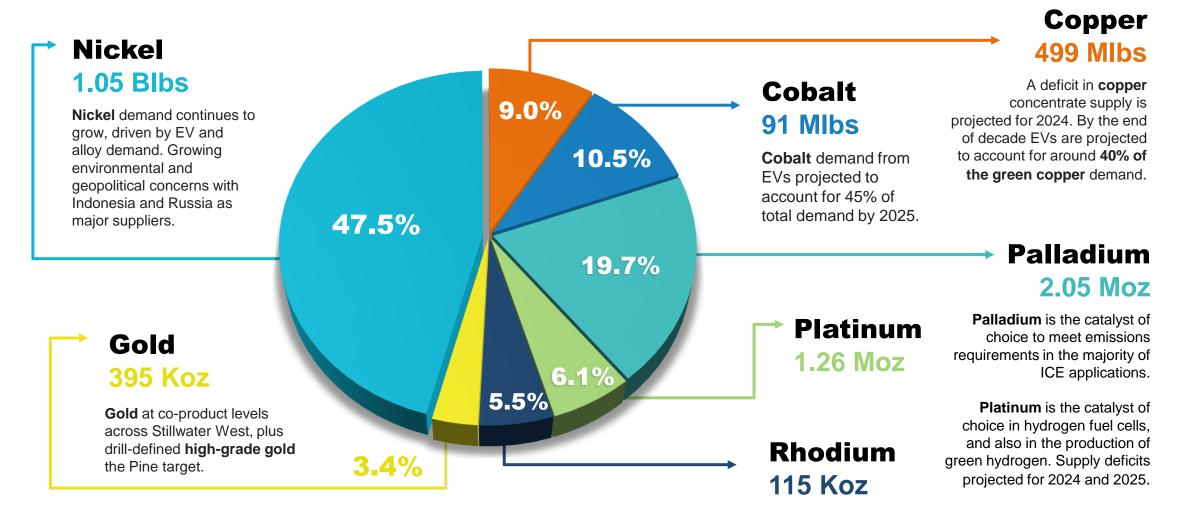
PGE + GOLD (4E) **BATTERY METALS World-class grade and scale** in a producing American Pd district **BASE CASE 1.64 Blbs** 3.81 Moz 0.20% NiEq cut-off 255 Mt at **0.39% NiEq** (1.19 g/t PdEq) 1.13% Sulphur **HIGHER GRADE 1.05 Blbs** 2.35 Moz 0.35% NiEq cut-off 120 Mt at **0.51% NiEq** (1.58 g/t PdEq) 1.79% Sulphur **363 Koz HIGH-GRADE 235 Mlbs** 0.70% NiEq cut-off 11.6 Mt at **1.05% NiEq** (3.24 g/t PdEq) 6.16% Sulphur



High-Demand Commodities

TSX-V: PGE OTCQB: PGEZF FSE: JOG

Attractive and 'Internally Hedged' Blend at Stillwater West¹





Montana - Resource Industries

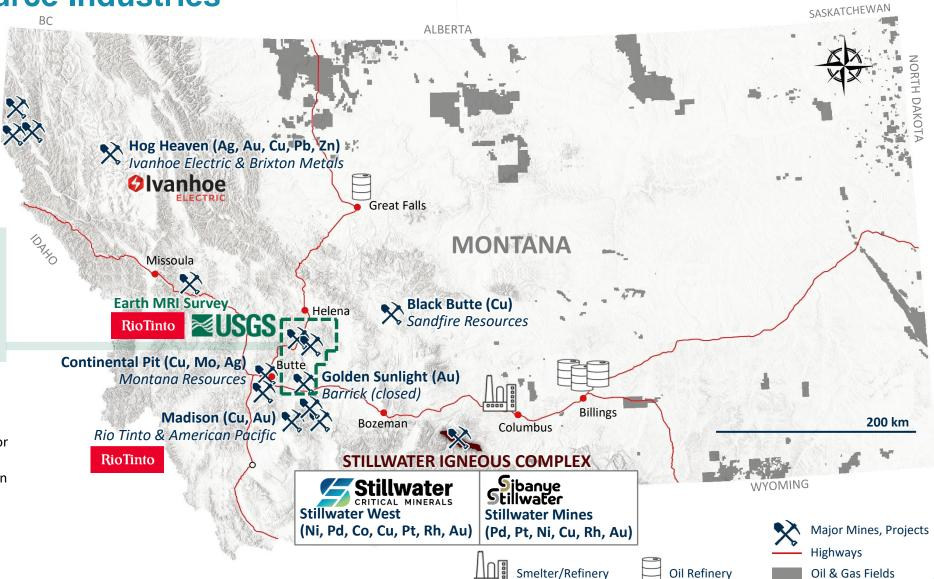
Long history of mineral wealth:

- Oil, gas, coal, and mining are major revenues for the state
- 1852 gold rush
- Dominant North American copper producer by WWI
- Major source of copper, chromium, Platinum Group Elements, gold, silver, other commodities

Rio Tinto partnered with the US Geological Survey for the Earth Mapping Resources Initiative, a large geophysical survey targeting critical minerals including rare earth elements, tellurium, tin, tungsten, also copper, molybdenum, and gold, in 2022

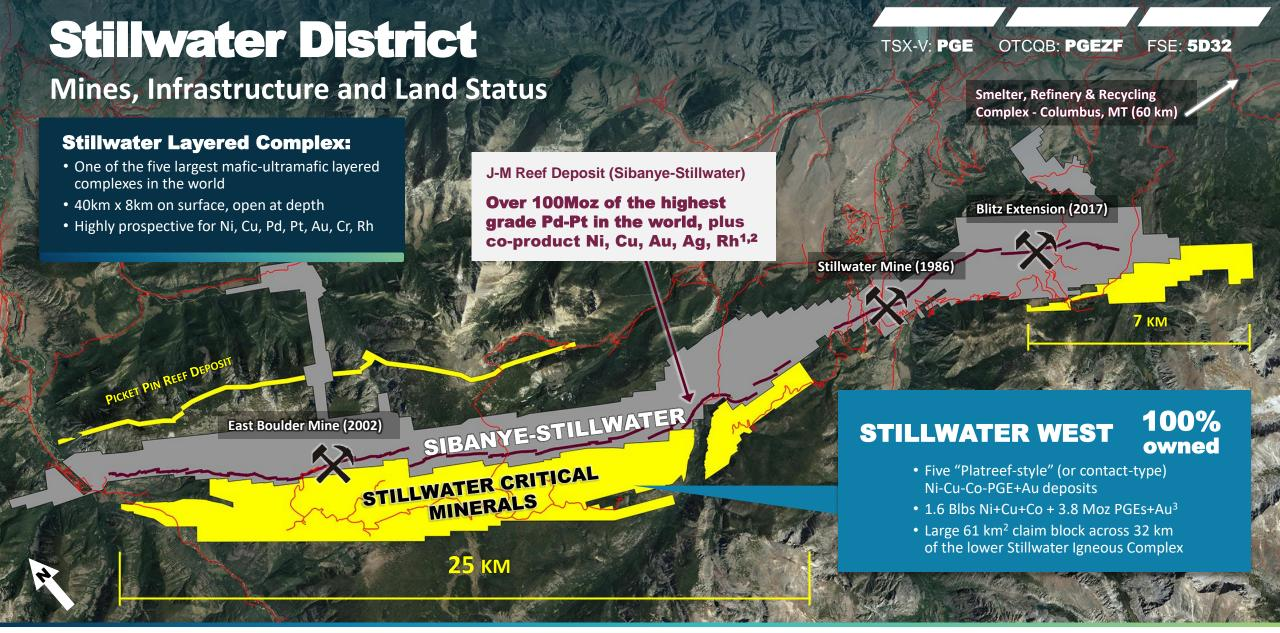
Other recent investments by major mining companies include:

- Ivanhoe at Hog Heaven: \$44.5M for 75% with Brixton Metals
- Rio Tinto at Madison: \$30M to earn 70% with American Pacific











1: References to adjoining properties are for illustrative purposes only and are not necessarily indicative of the exploration potential, extent or nature of mineralization or potential future results of the Company's projects.

2: Includes current reserves and resources, and over 15Moz of past production. Based on publicly disclosed production statistics of Sibanye-Stillwater including most recent CPR: https://www.sibanyestillwater.com/business/reserves-and-resources/

3: See news release January 25, 2023. Mineral Resources are reported at cut-off grades of 0.20% NiEq.

Stillwater West

Correct Location in a World-Class Complex

Approx. level of **East Boulder Mine** Simplified (Sibanye-Stillwater) schematic cross-section **Picket Pin Reef** of the Stillwater Igneous (Stillwater Critical) Complex **J-M Reef Deposit** Stillwater West (Sibanye-Stillwater) deposits km (approx)

The Stillwater complex shares many similarities with South Africa's **Bushveld complex**

OTCQB: PGEZF

FSE: JOG

TSX-V: PGE

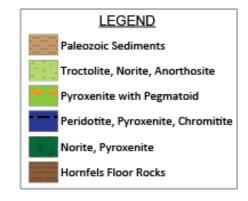
- The J-M Reef was discovered in the 1970s based on parallels with similar deposits in the Bushveld complex
- Stillwater Critical Minerals is uniquely positioned to expand the "Platreef-in-Montana" model, with demonstrated large-scale and high-grade Ni/Cu sulphide contact-type mineralization across the lower Stillwater complex

Reef Setting

Comparable to the Bushveld's Merensky and UG2 reef deposits

Platreef Setting

- Big, bulk tonnage 'contact-type' Ni/Cu sulphide deposits with PGEs and gold
- Location of Stillwater Critical Minerals' deposits (surface to 400m depth)
- · Global examples include the giant mines on the north limb of the Bushveld (or Platreef): Anglo American's Mogalakwena mine, and Ivanhoe's Platreef mine





Area Enlarged Above in Cross-Section

^{1:} References to adjoining properties are for illustrative purposes only and are not necessarily indicative of the exploration potential, extent or nature of mineralization or potential future results of the Company's projects.

Platreef-style Deposits

The World's "Porphyry-Scale" Nickel and PGE Deposits

Platreef-style deposits

The two mines on the Platreef are the largest nickel producers in South Africa and are among the very largest and most profitable nickel and PGE mines in the world.

Anglo American began production at Mogalakwena in 1993, and Ivanhoe Mines' adjacent Platreef mine is nearing production.

The Stillwater Layered Mafic-Ultramafic Complex is among the top five largest in the world and shares many similarities with the South Africa's Bushveld Complex.

The Stillwater West project covers the lower Stillwater Complex and the stratigraphic equivalent of the Platreef district, in Montana.

Ivanhoe Mines Platreef Deposit 8 Blbs Ni+Cu & 95 Moz PGEs¹



IVANHOE MINES

Mogalakwena "Platreef" Deposit (Anglo American) 15 Blbs Ni+Cu & 152 Moz PGEs²

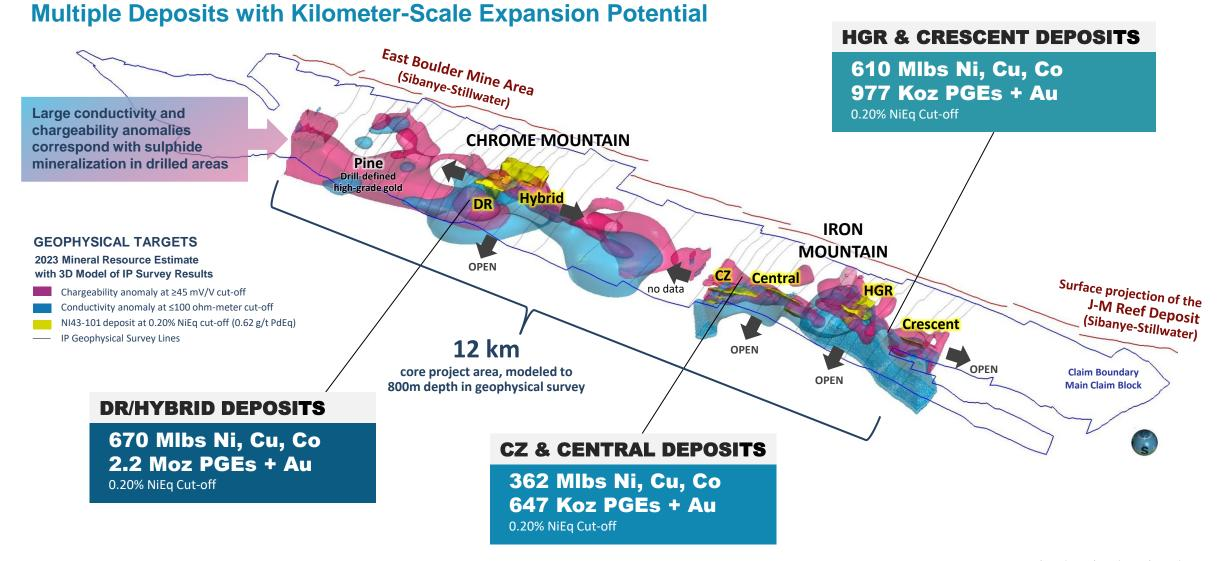






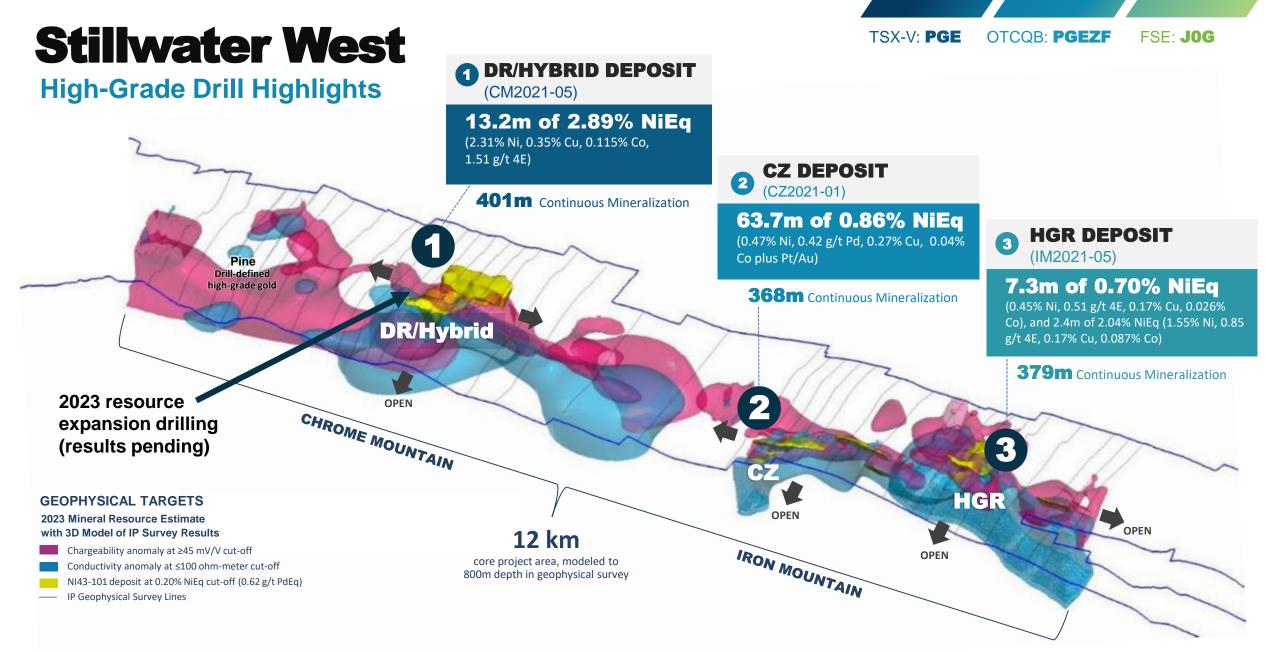
Stillwater West

TSX-V: **PGE** OTCQB: **PGEZF** FSE: **J0G**





See news release January 25, 2023. Mineral Resources are reported at cut-off grades of 0.20, 0.35, and 0.70% NiEq. Cut-off grades and equivalents are based on metal prices of \$9.00/lb Ni, \$3.75/lb Cu, \$24.00/lb Co, \$1,000/oz Pt, \$2,000/oz Pt and \$1,800/oz Au, with assumed metal recoveries of 80% for Ni, 85% for copper, 80% for Co, Pt, Pd and Au, a mining cost of U\$\$2.50/t rock and processing and G&A cost of U\$\$18.00/t mineralized material. Mineral Resources are not Mineral Resources are uncertain in ature and there has been insufficient exploration to define these Inferred Resources as Indicated or Measured. However, based on the current knowledge of the deposits, it is reasonably expected that the majority of Inferred Mineral Resources could be upgraded to Indicated Mineral Resources with continued exploration.





See news release January 25, 2023. Mineral Resources are presented at a cut-off grade of 0.20% NiEq. Cut-off grades and equivalents are based on metal prices of \$9.00/lb Ni, \$3.75/lb Cu, \$24.00/lb Co, \$1,000/oz Pt, \$2,000/oz Pd and \$1,800/oz Au, with assumed metal recoveries of 80% for Co, Pt, Pd and Au, a mining cost of U\$\$2.50/t rock and processing and G&A cost of U\$\$18.00/t mineralized material. Mineral Resources are not Mineral Resources are uncertain in nature and there has been insufficient exploration to define these Inferred Resources as Indicated or Measured. However, based on the current knowledge of the deposits, it is reasonably expected that the majority of Inferred Mineral Resources with continued exploration.

2023 Expansion Drilling



Chrome Mountain, August 2023

Area west of hole CM2021-05 with 13.2m of 2.31% Ni, 0.35% Cu, 0.115% Co, 1.51 g/t 4E within 401m of continuous mineralization in the N1 structure



CM2023-04

Significant sulphide mineralization in hole CM2023-04 around 369 feet (112.5 meters) depth in the N3 structure



** Assays pending **

CM2023-05

Significant sulphide mineralization in hole CM2023-05 around 509 feet (155 meters) depth in a new EM anomaly



2023 Expansion Drilling

CM2023-06

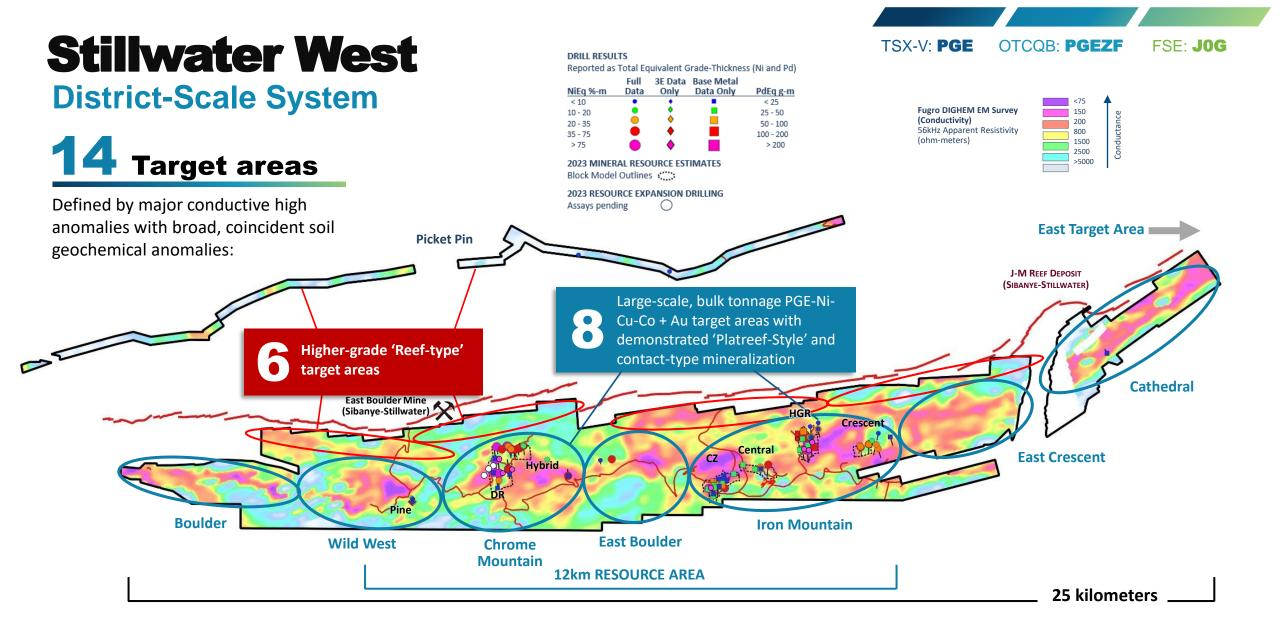
Significant sulphide mineralization from 865' to 888' (263.7 to 270.7m) depth as part of a broader mineralized interval from approximately 841' to 919' (256.4 to 280.1 m) depth which tested a large and previously untested geophysical anomaly.



** Assays pending **







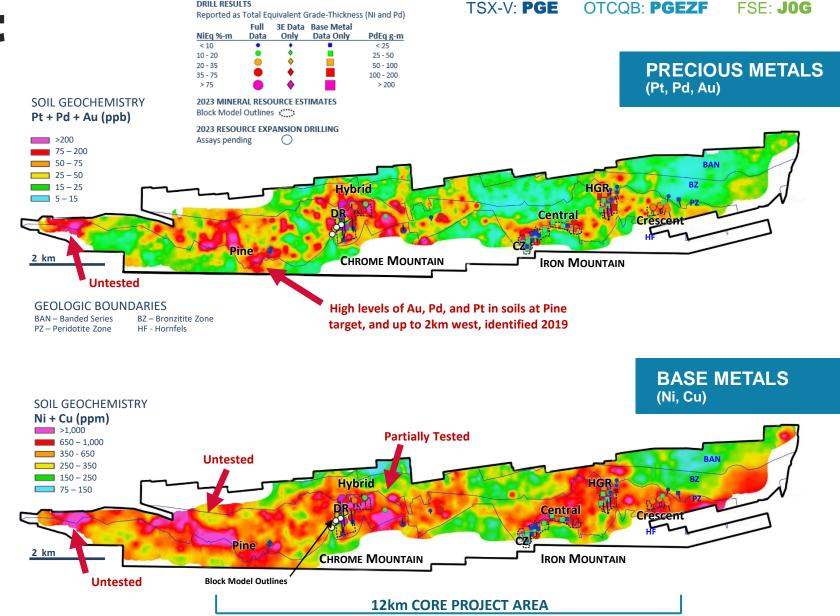


Stillwater West

Soil Geochemistry

Highly anomalous precious and base metal values cover 25km strike in lower Stillwater stratigraphy

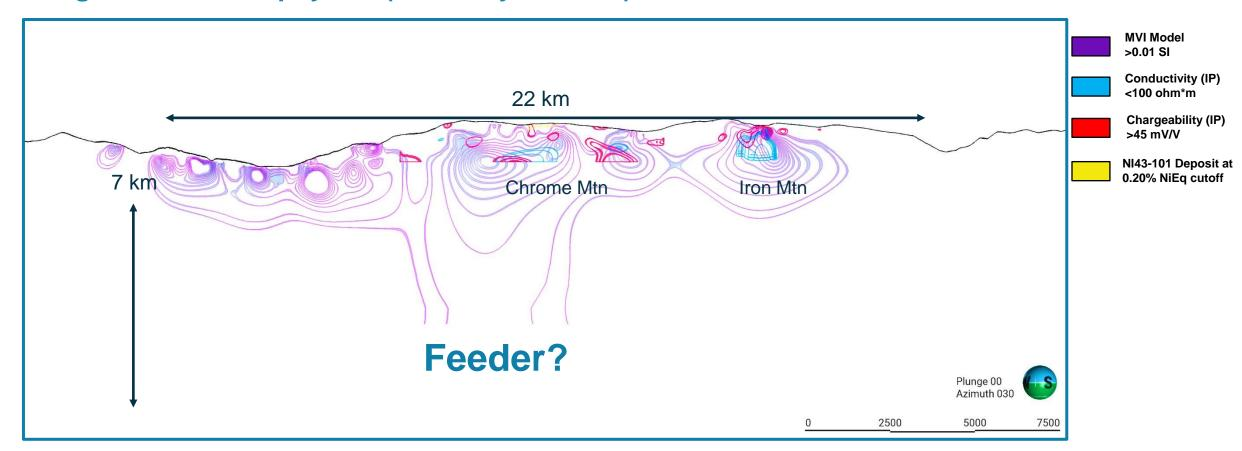
- High levels of platinum, palladium, gold, nickel, copper and other metals in soil geochemistry across very large areas
- Gold, cobalt, chromium and other metals also highly anomalous across large areas
- Strong soil response proximal to known mineralization in deposit areas provide priority targets and demonstrates the effectiveness of soils as an exploration tool at Stillwater, especially in the Peridotite Zone (PZ)
- Four new kilometer-scale soil anomalies identified (untested to date) in 2019, including expansion of highly anomalous gold in soils at Pine target area
- Strong spatial correlation with broad, highlevel electro-magnetic conductor anomalies





Stillwater West

Long-Section – Geophysics (IP Survey and MVI)



Very large-scale Magnetic Vector Inversion, conductivity, and chargeability anomalies demonstrate exceptional expansion at depth, including possible magmatic feeder zones.



Milestones and Catalysts



2024 & Beyond

2023

2022

2021

2019 - 2020

2017 - 2018

- Initial acquisition
- Property consolidation
- Data consolidation
- Compilation and modeling
- Initial field programs
- Collaboration with USGS

- Drill programs
- First IP survey
- Confirm Platreef model
- Collaboration with GoldSpot
- 3D model over core area
- Expansion of land package

- Inaugural resource estimates
- Expansion drill campaign
- Expanded IP survey
- Earn-in agreement by Heritage on Drayton-Black Lake
- Key additions to technical team
- Channel sampling program
- Refinement of geologic model
- Gravity survey

Second resource estimate

TSX-V: PGE

- Glencore investment
- Expansion drill campaign
- Cornell University / DoE funding
- Board addition

2023 drill results

OTCQB: PGEZF

FSE: JOG

- Kluane project updates
- Heritage Mining updates
- Resource update
- 2024 expansion plans
- Metallurgical studies







Capital Structure

And relative share price performance

Share price (as of March 28, 2024)	C\$0.15
Shares issued & outstanding	198M
Options (average exercise price: \$0.25)	18M
Warrants (average exercise price: \$0.36)	43M
Fully diluted shares	260M
Market capitalization (basic)	С\$30М
Cash & cash equivalents	~C\$1.8M

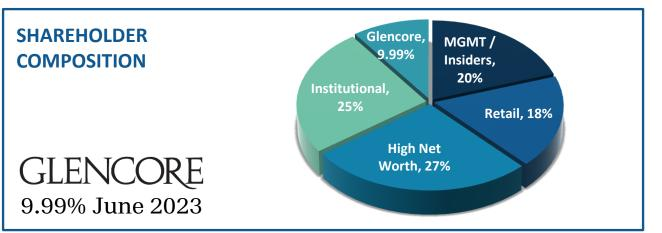
Securities:

• 11.25M Heritage Mining shares (HML), plus warrant coverage for 6M additional shares





Industrial Metals ETF Platinum **Palladium**











FSE: JOG





Completed recent drill program backed by Glencore funding



Team includes ex Ivanhoe geologists & Platreef experts



Active, historic, and famously metal-rich district



World-class mineral resource estimate



Demonstrated expansion potential



Timing – Growth-stage company



Attractive mix of in-demand commodities

The largest nickel project in an active U.S. mining district

Potential to be a world-class, US-based source of battery metals & platinum group elements





The Metallic Group

A Collaboration of Leading, Independent Exploration Companies







Building on a proven model for value creation



Board and Management with extensive experience in exploration and mining industry, raising over \$650 million in project financing



Awarded for excellence in environmental stewardship demonstrating commitment to responsible resource development and appropriate ESG practices



Putting together industry leading agreements with Alaska Native Corporations and First Nations

A Track Record of Discoveries



Credited with the discovery and advancement of major precious and base metal deposits globally:

Donlin Creek, Alaska:

M&I 40 Moz Au¹

Galore Creek, British Columbia:

M&I 9.5 Blbs Cu, 8 Moz Au & 145 Moz Ag Inf 3.2 Blbs Cu, 3 Moz Au & 50 Moz Ag²

Platreef, South Africa:

M&I 41.9 Moz PGE+Au & 3.7 Blbs Ni + Cu Inf 52.8 Moz PGE+Au & 5.2 Blbs Ni + Cu³ Experience with leading explorers, developers and producers

NOVAGOLD







BARRICK

TSX-V: PGE OTCQB: PGEZF FSE: JOG

Appendix ITECHNICAL



Timing – Project Stage

Investors seeking higher returns

2-3 years

Discovery

Exploration risk

Investors

Studies

Risks

Share

Value Per

The Lassonde Curve: Company Development Stages & Value Creation

potential

Resource increases

2-3 years

Resource

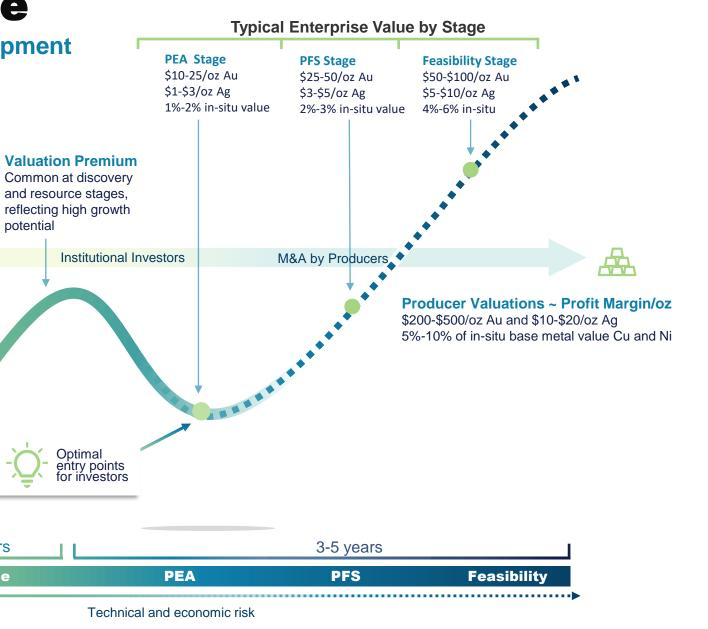
and upgrades

Integration of Platreef

deposit model

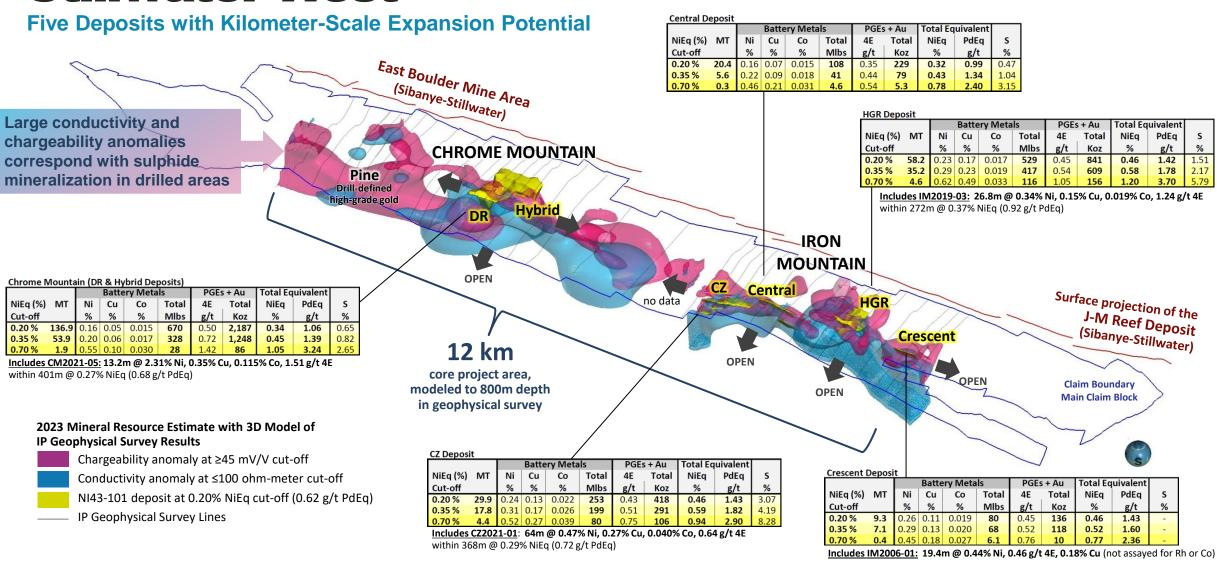
illwater

TSX-V: PGE OTCQB: PGEZF FSE: JOG



Stillwater West

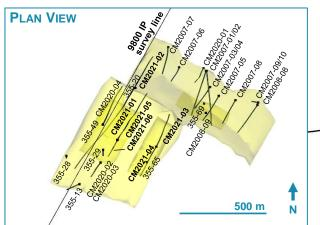
TSX-V: **PGE** OTCQB: **PGEZF** FSE: **J0G**



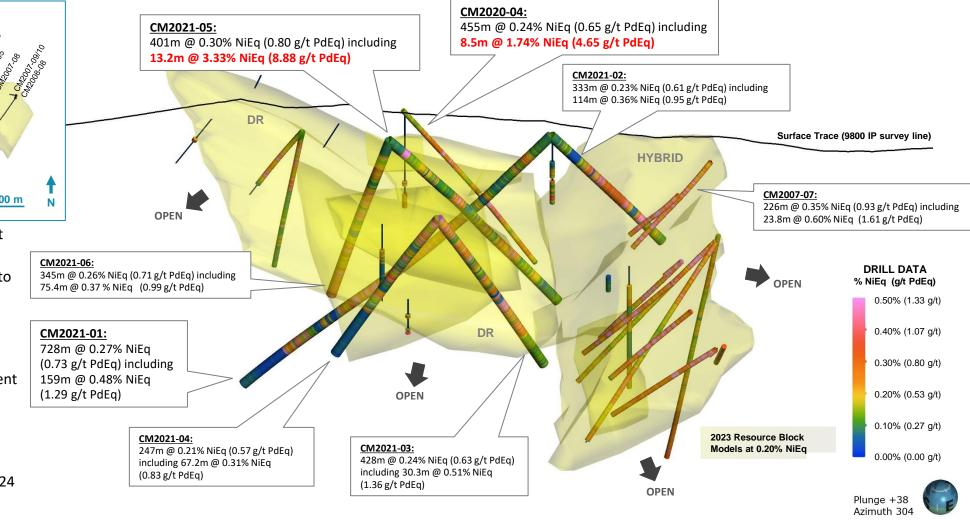


See news release January 25, 2023. Mineral Resources are reported at cut-off grades of 0.20, 0.35, and 0.70% NiEq. Cut-off grades and equivalents are based on metal prices of \$9.00/lb Ni, \$3.75/lb Cu, \$24.00/lb Co, \$1,000/oz Pt, \$2,000/oz Pt \$2,000/oz Pt and \$1,800/oz Au, with assumed metal recoveries of 80% for Ni, 85% for copper, 80% for Co, Pt, Pd and Au, a mining cost of US\$2.50/t rock and processing and G&A cost of US\$18.00/t mineralized material. Mineral Resources are not Mineral Reserves as they do not have demonstrated economic viability. The quantity and grade of reported Inferred Resources are uncertain in nature and there has been insufficient exploration to define these Inferred Resources as Indicated or Measured. However, based on the current knowledge of the deposits, it is reasonably expected that the majority of Inferred Mineral Resources could be upgraded to Indicated Mineral Resources with continued exploration.

Chrome Mountain - DR/Hybrid Deposit Resource Models with Select Drill Results



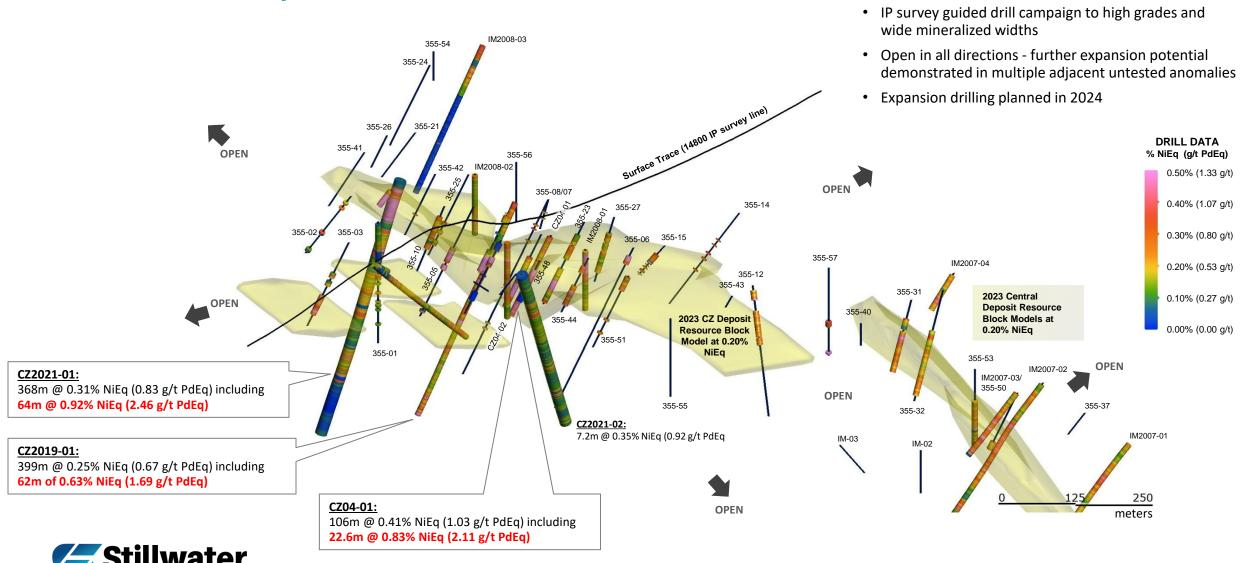
- Significant expansion at low cost in 2023 resource update
- IP survey guided drill campaign to the highest grades and widest mineralized widths to date
- Open in all directions
- Further expansion potential demonstrated in multiple adjacent untested anomalies
- Expansion drilling completed 2023, results pending
- Resource update and additional expansion drilling planned in 2024





Stillwater West

CZ and Central Deposit Areas – Iron Mountain



TSX-V: PGE

resource update

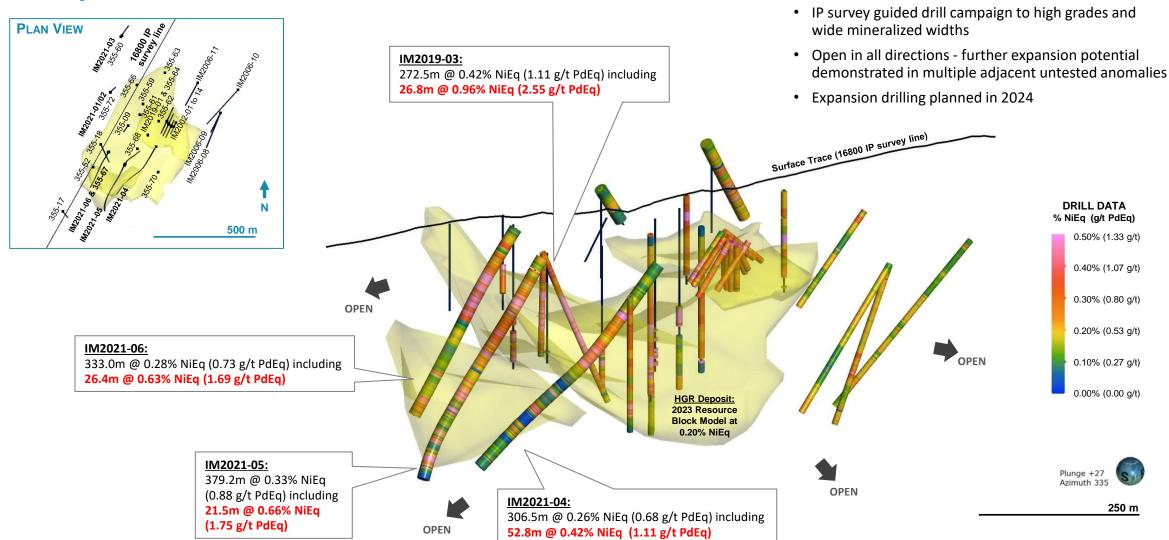
OTCQB: PGEZF

Significant expansion at low discovery cost in 2023

FSE: JOG

Stillwater West

HGR Deposit Area - Iron Mountain



TSX-V: PGE

resource update

OTCQB: PGEZF

• Significant expansion at low discovery cost in 2023

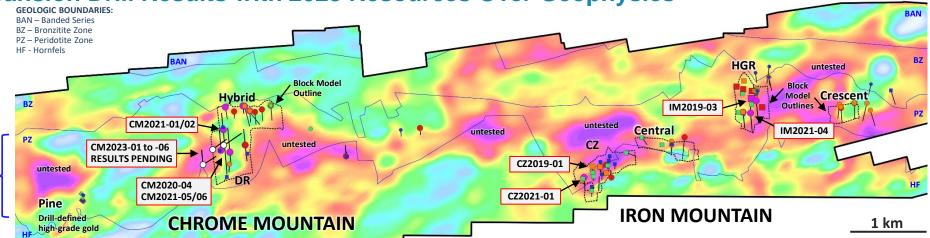
FSE: JOG



OTCQB: **PGEZF**

FSE: **JOG**

Expansion Drill Results with 2023 Resources Over Geophysics



DR and Hybrid Deposit Area (Chrome Mountain)

	IN.	TERVAI	_		PREC	CIOUS	METALS			BASE I	TOTAL METAL			
	1											EQUIVALENT		
HOLE ID	From	To	Width	Pt	Pd	Au	Rh*	4E*	Ni	Cu	Co	NiEq	PdEq	NiEq
	(m)	(m)	(m)	(g/t)	(g/t)	(g/t)	(g/t)	(g/t)	(%)	(%)	(%)	(%)	(Pd g/t)	(Ni %)
CM2020-04	0.0	454.8	454.8	0.04	0.07	0.02	-	0.13	0.14	0.020	0.014	0.19	0.65	0.24
	99.4	192.0	92.7	0.08	0.17	0.07	0.021	0.34	0.20	0.023	0.016	0.26	1.08	0.40
	123.7	177.4	53.6		0.25	0.12	0.032	0.51	0.27	0.036	0.018	0.34	1.49	0.56
	128.6	137.2	8.5	0.08	0.32	0.69	0.011	1.10	1.11	0.188	0.053	1.35	4.65	1.74
	149.4	177.4	28.0	0.19	0.37	0.01	0.057	0.63	0.07	0.009	0.010	0.11	1.07	0.40
CM2021-01	0.0	728.1	728.1	0.12	0.17	0.02	*	0.31	0.13	0.03	0.013	0.18	0.73	0.27
	230.5	583.4	352.9	0.21	0.27	0.03	*	0.52	0.17	0.04	0.015	0.23	1.04	0.39
	397.2	447.4	50.2	0.48	0.48	0.04	*	1.00	0.19	0.03	0.015	0.25	1.45	0.54
	423.4	430.6	7.2	0.93	1.33	0.05	*	2.32	0.24	0.03	0.018	0.31	2.72	1.02
	479.8	549.2	69.4	0.27	0.47	0.06	*	0.80	0.18	0.04	0.017	0.25	1.35	0.51
	687.4	728.1	40.7	0.07	0.20	0.02	*	0.28	0.18	0.07	0.021	0.27	0.97	0.36
CM2021-05	36.4	437.2	400.8	0.06	0.12	0.04	*	0.22	0.17	0.03	0.015	0.22	0.80	0.30
	36.4	132.4	96.0	0.06	0.12	0.12	0.002	0.30	0.40	0.05	0.024	0.50	1.56	0.60
	37.6	50.8	13.2	0.25	0.43	0.82	0.015	1.51	2.31	0.35	0.115	2.81	8.88	3.33
	37.6	43.6	6.0	0.50	0.77	1.34	0.025	2.63	3.47	0.24	0.195	4.15	13.43	5.04
	176.8	210.4	33.6	0.12	0.42	0.03	*	0.57	0.14	0.04	0.014	0.20	1.03	0.39
	190.0	208.0	18.0	0.18	0.58	0.04	*	0.80	0.16	0.05	0.015	0.23	1.32	0.49
	191.2	196.0	4.8	0.40	1.41	0.09	0.000	1.91	0.21	0.07	0.016	0.30	2.51	0.94
	308.8	371.2	62.4	0.10	0.19	0.03	0.014	0.33	0.13	0.04	0.015	0.19	0.86	0.32
	340.0	364.0	24.0	0.18	0.35	0.05	0.029	0.61	0.14	0.05	0.014	0.21	1.21	0.46

^{* -} assays pending

PERIDOTITE

ZONE

					_
C7 and	HGR D	annsit /	Arpac (I	ron Mo	untain)

	IN.	TERVAI	L		PREC	cious i	METALS			BASE N	TOTAL METAL			
	l .										EQUIVALENT			
HOLE ID	From	To	Width	Pt	Pd	Au	Rh*	4E*	Ni	Cu	Co	NiEq	PdEq	NiEq
	(m)	(m)	(m)	(g/t)	(g/t)	(g/t)	(g/t)	(g/t)	(%)	(%)	(%)	(%)	(Pd g/t)	(Ni %)
CZ DEPOSIT AR	EA													
CZ2019-01	0.0	398.5	398.5	0.07	0.13	0.02	-	0.23	0.11	0.044	0.014	0.17	0.67	0.25
	117.2	179.2	62.0	0.18	0.34	0.05	0.009	0.58	0.30	0.127	0.025	0.43	1.69	0.63
	0.0 398.5 398. 117.2 179.2 62. 117.2 125.0 7. 10.8 378.4 367. 13.2 76.9 63. 32.8 76.9 44. T AREA 0.0 272.5 272. 79.9 133.5 53.		7.8	0.24	0.48	0.04	0.044	0.80	0.50	0.200	0.042	0.72	2.82	1.06
CZ2021-01	10.8	378.4	367.6	0.06	0.17	0.02	*	0.26	0.15	0.06	0.015	0.23	0.83	0.31
	13.2	76.9	63.7	0.12	0.42	0.07	*	0.61	0.47	0.27	0.040	0.71	2.46	0.92
	32.8	76.9	44.1	0.12	0.49	0.09	*	0.71	0.57	0.34	0.045	0.86	2.94	1.10
HGR DEPOSIT A	REA													
IM2019-03	0.0	272.5	272.5	0.11	0.22	0.03	-	0.37	0.20	0.114	0.016	0.30	1.10	0.41
	79.9	133.5	53.6	0.26	0.59	0.07	0.037	0.96	0.28	0.126	0.019	0.40	2.06	0.77
	94.5	121.3	26.8	0.33	0.77	0.08	0.049	1.24	0.34	0.153	0.019	0.47	2.53	0.95
	140.8	215.8	75.0	0.09	0.18	0.04	-	0.31	0.25	0.201	0.017	0.40	1.34	0.50
IM-2021-05	0.0	379.2	379.2	0.07	0.13	0.02	n/a	0.22	0.17	0.09	0.014	0.25	0.88	0.33
	47.6	180.8	133.2	0.09	0.18	0.03	*	0.30	0.18	0.10	0.015	0.27	1.01	0.38
	66.8	99.2	32.4	0.15	0.30	0.04	0.017	0.50	0.22	0.11	0.016	0.32	1.36	0.51
	221.5	281.4	59.9		0.10	0.02	*	0.19	0.19	0.15	0.014	0.31	1.01	0.38
	310.2	378.0	67.8		0.16	0.03	*	0.26	0.25	0.14	0.016	0.37	1.22	0.46
	313.4	334.9	21.5		0.24	0.04	0.013	0.35	0.38	0.13	0.024	0.51	1.75	0.66
	313.4	315.8	2.4		0.65	0.11	0.086	0.85	1.55	0.17	0.087	1.88	6.25	2.34
	327.7	334.9	7.3		0.34	0.04	0.007	0.51	0.45	0.17	0.026	0.61	2.11	0.79
	346.8	347.8	1.0		0.31	0.11	0.090	0.55	2.52	0.31	0.097	2.95	8.81	3.30
	354.3	364.8	10.5		0.22	0.04	*	0.33	0.34	0.33	0.018	0.56	1.77	0.67
	354.3	355.5	1.2	0.07	0.82	0.06	*	0.95	1.33	0.71	0.055	1.84	5.82	2.18

assays pending n/a - not av

DRILL RESULTS

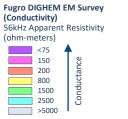
Reported as Total Equivalent Grade-Thickness (Ni and Pd)



2023 MINERAL RESOURCE ESTIMATES
Block Model Outlines : ::::

2023 RESOURCE EXPANSION DRILLING

Assays pending



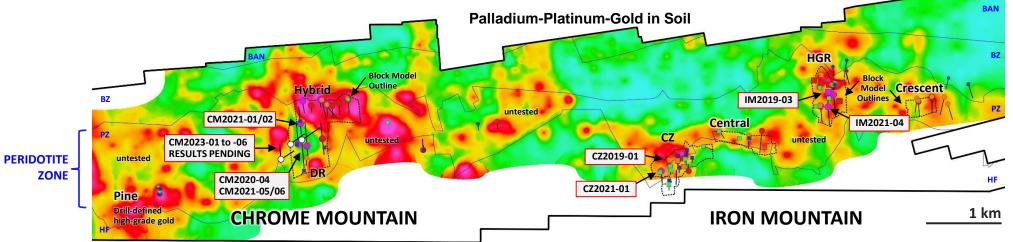
GEOLOGIC BOUNDARIES:

BAN – Banded Series BZ – Bronzitite Zone PZ – Peridotite Zone HF - Hornfels

- Kilometer-scale conductive anomalies demonstrate significant expansion potential
- Peridotite zone (PZ) highly prospective, hosts all five deposits to date
- Wide intervals of lower-grade mineralization include successively higher-grade intervals, demonstrating good continuity and providing optionality on possible mine methods



Expansion Drill Results with 2023 Resources Over Multi-Kilometer-Scale Metals-in-Soil Anomalies



Palladium-Platinum-Gold soil geochemistry Pt + Pd + Au (ppb)



DRILL RESULTS

Reported as Total Equivalent Grade-Thickness (Ni and Pd)

NIE 0/	Full		Base Metal	D-IF
NiEq %-m	Data	Only	Data Only	PdEq g-m
< 10	•	•	•	< 25
10 - 20	•	•	_	25 - 50
20 - 35	<u> </u>	♦		50 - 100
35 - 75		•		100 - 200
> 75		(> 200

2023 MINERAL RESOURCE ESTIMATES

Block Model Outlines ::::

2023 RESOURCE EXPANSION DRILLING
Assays pending

Nickel-Copper

SOIL GEOCHEMISTRY

Ni + Cu (ppm)

>1,000

350 - 650 250 - 350 150 - 250

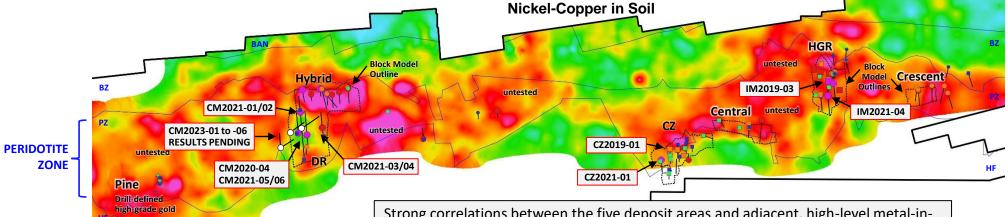
150 – 250 75 – 150

GEOLOGIC BOUNDARIES:

BAN – Banded Series

BZ – Bronzitite Zone PZ – Peridotite Zone

HF - Hornfels

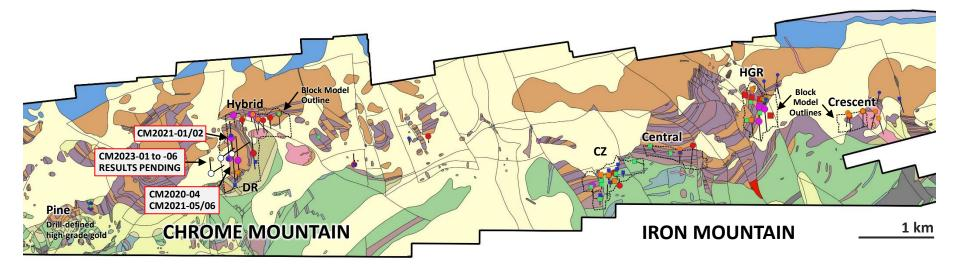


Stillwater CRITICAL MINERALS

Strong correlations between the five deposit areas and adjacent, high-level metal-insoil anomalies and coincident geophysical anomalies demonstrate exceptional expansion potential across tens of kilometers in the lower Stillwater complex

TSX-V: **PGE** OTCQB: **PGEZF** FSE: **J0G**

2023 Resource Outlines Over Geology



DRILL RESULTS

Reported as Total Equivalent Grade-Thickness (Ni and Pd)

NiEq %-m	Full Data	3E Data Only	Base Metal Data Only	PdEq g-m
< 10	•	•	•	< 25
10 - 20	•	•	_	25 - 50
20 - 35	_	♦	_	50 - 100
35 - 75		•		100 - 200
> 75		(> 200

2023 MINERAL RESOURCE ESTIMATES

Block Model Outlines ::::

2023 RESOURCE EXPANSION DRILLINGAssays pending

GEOLOGY

Overburden

Banded Series (Ban)

Bronzite cumulate (bC)

Olivine cumulate (oC)

Intrusive dunite (ioC)

Bronzite cumulate (bbC)

2023 Stillwater West Mineral Resource Estimate – Grade and Contained Metal at Three Cut-Off Grades – All Deposit Areas

		GRADE Base & Battery Metals Platinum Group & Precious Metals Total Total												CONTAINED METAL											
CUT-OFF TONNAGE Base & Battery Metals			ls	Pla	tinum Gr	oup & Pre	cious Met	als	Total	Total		Base & Battery Metals				Platinum Group & Precious Metals					Total	Total			
GRADE	TONNAGE	Ni	Cu	Co	NiEq	Pt	Pd	Au	Rh	4E	NiEq	PdEq	S	Ni	Cu	Co	Total	Pt	Pd	Au	Rh	Total	NiEq	PdEq	Cr
	MT	%	%	%	%	g/t	g/t	g/t	g/t	g/t	%	g/t	%	Mlbs	Mlbs	Mlbs	Mlbs	Koz	Koz	Koz	Koz	Koz	Mlbs	Koz	Mlbs
0.20% NiEq	254.8	0.19	0.09	0.02	0.27	0.15	0.25	0.05	0.016	0.47	0.39	1.19	1.13	1,051	499	91.1	1,641	1,256	2,046	395	115	3,811	2,175	9,788	2,267
0.35% NiEq	119.6	0.25	0.13	0.02	0.35	0.20	0.33	0.07	0.019	0.61	0.51	1.58	1.79	651	352	50.1	1,054	753	1,271	257	64	2,346	1,349	6,072	1,149
0.70% NiEq	11.6	0.56	0.33	0.03	0.79	0.27	0.54	0.15	0.019	0.98	1.05	3.24	6.16	143	83	8.9	235	100	202	55	7	363	268	1,207	102

See news release Jan 25, 2023. Rh modeled but not included in equivalents. Equivalency calculations and cut-off grades based on the following prices and recoveries: \$9.00/lb Ni (80%); \$3.75/lb Cu (85%); \$24.00/lb Co (80%); \$1,000/oz Pt (80%); \$2,000/oz Pd (80%); \$1,800/oz Au (80%).

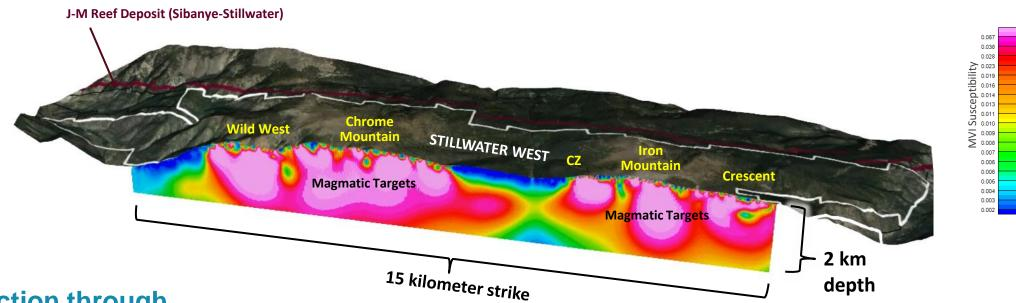
Extensive drill data base to guide resource expansion:

- 156 holes define current deposits
- Additional 80 holes across property to speed resource expansion, including 2023 expansion drilling



Stillwater west

Kilometer-Scale Magmatic Targets in a Famously Metal-Rich District



Long-section through Stillwater West

Magnetic Vector Inversion (MVI) results showing kilometer-scale exploration targets (pink areas) that continue below known mineralized areas at Stillwater West, including the five deposit areas (yellow text). Potential for significant depth extension, including possible magmatic feeder zones.



TSX-V: PGE OTCQB: PGEZF FSE: JOG

Appendix IIOTHER ASSETS



Drayton - Black Lake

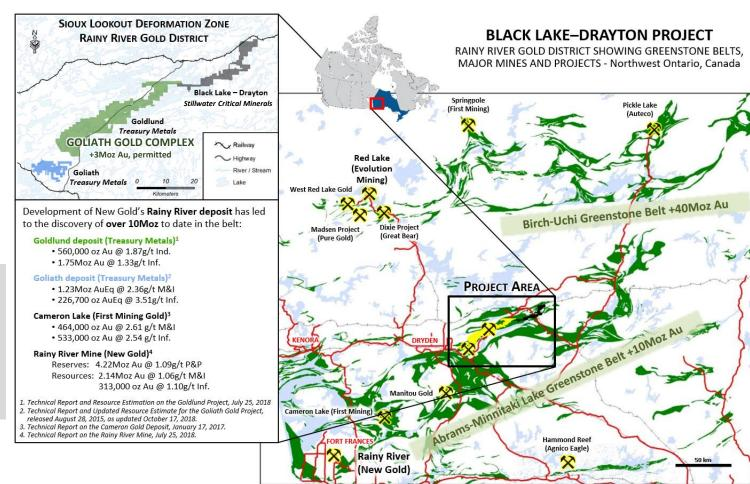
Earn-In Deal With Heritage Mining on High-Grade Gold Project in Active Rainy River District

OVERVIEW

- 142 km² land package adjoining Treasury Metals' +3Moz Goliath Gold Complex
- 30km of underexplored Archean greenstone strike
- Well-defined, near-term drill targets over four zones, based on over 100 years of exploration data from 176 diamond drill holes totaling approximately 20km
- · Direct road access, close to rail and power
- Discovery and development of Rainy River lead the district in the 1990s, which is now over 14Moz and growing

EARN-IN WITH HERITAGE MINING

- Definitive agreement (as amened) signed November 2021 grants Heritage right to earn up to a 90% interest over four years by:
 - Issuing 13.45M shares and 6M warrants, plus \$170,000 cash
 - Completing \$5M in exploration
 - Granting SWCM a 10% carried interest through Feasibility Study
 - Paying up to \$10M in discovery bonuses at \$1/oz Au or AuEq





Kluane PGE-Ni-Cu project

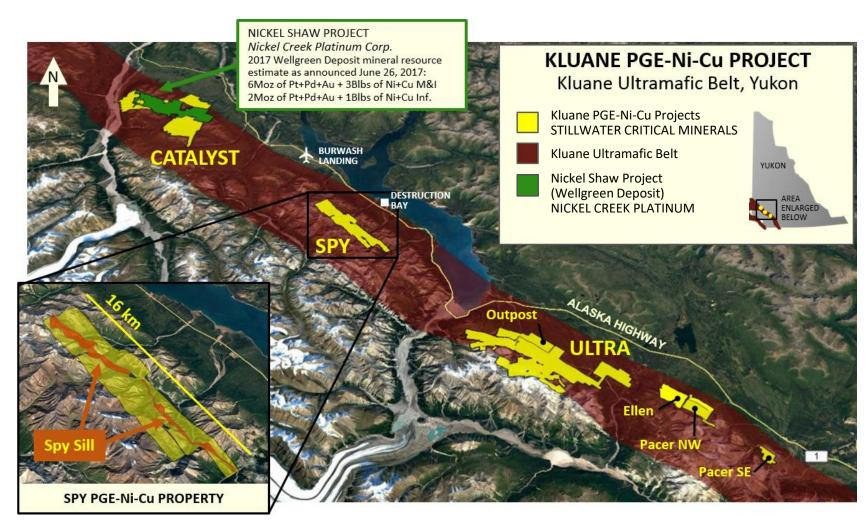
Premier land position in an emerging, world-class Canadian PGE-Ni-Cu district

OVERVIEW

- Kluane Mafic-Ultramafic belt extends 600 km from northern British Columbia to central Alaska and hosts known PGE-Ni-Cu deposits
- 100% ownership in four claim blocks
- The multi-million-ounce Wellgreen PGE-Ni-Cu-Co deposit demonstrates the world-class potential of the belt
- Similar geology to largest known PGE-Ni-Cu deposits including the Bushveld and Stillwater complexes

NEAR-TERM PRIORITY

- Continue ongoing discussions re best avenue to monetize asset
- Undertake modest surface exploration program to expand known mineralization, refine targets





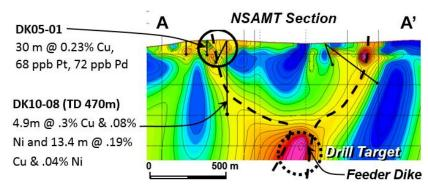


Other Assets

Duke Island (SE Alaska)

Significant Cu-Ni-PGE asset available for deal

- 100% owned
- Significantly elevated Cu, Ni, and Fe relative to most Ural–Alaska complexes
- up to 1.95% Cu, 0.25% Ni and 1g/t combined PGEs in mafic/ultramafic host rocks
- Past drilling has encountered up to 387 feet of disseminated and semi massive sulfide mineralization with Cu and Ni grades
- Multiple targets only the Marquis target has been partially tested by drilling



Airborne and surface geophysical surveys indicate a possible feeder dike at depth has not yet been penetrated by deep drilling

Yankee-Dundee Mine (SE British Columbia)

Potential Royalty Revenues, Back-in Rights

- Stillwater consolidated the historic Ymir Camp, once the largest silver producer in the British Commonwealth
- Total production 883,000 tonnes @ 10g/t Au and 60g/t Ag (over \$500M gross today)
- Property was sold in 2013 for:
 - \$50,000 annual Advance Royalty payments
 - \$1.5M production payments plus 2.5% royalty
 - \$4M total buy-out on royalties and production payments
- Stillwater maintains a back-in right for the property



The Yankee Girl Mine Mill, Wildhorse Adit, and Ymir Mine









Stillwater Critical Minerals Corp.

Suite 904 - 409 Granville Street Vancouver, BC, Canada, V6C 1T2 Email: info@criticalminerals.com

Tel: 604.357.4790

Toll Free: 888.432.0075

CRITICALMINERALS.COM

